ATHLETICS COMPLEX IMPROVEMENTS AT JARRELL HIGH SCHOOL JARRELL I.S.D. JARRELL, TEXAS

High School Stadium Parking Lot and East Driveway

PACKAGE 1 - CIVIL

Date

ATHLETICS COMPLEX IMPROVEMENT
AT JARRELL HIGH SCHOOL
FOR
JARRELL I.S.D.
1100 FM 487. JARRELL, TEXAS 7653





COVER SHEET

PACKAGE 1

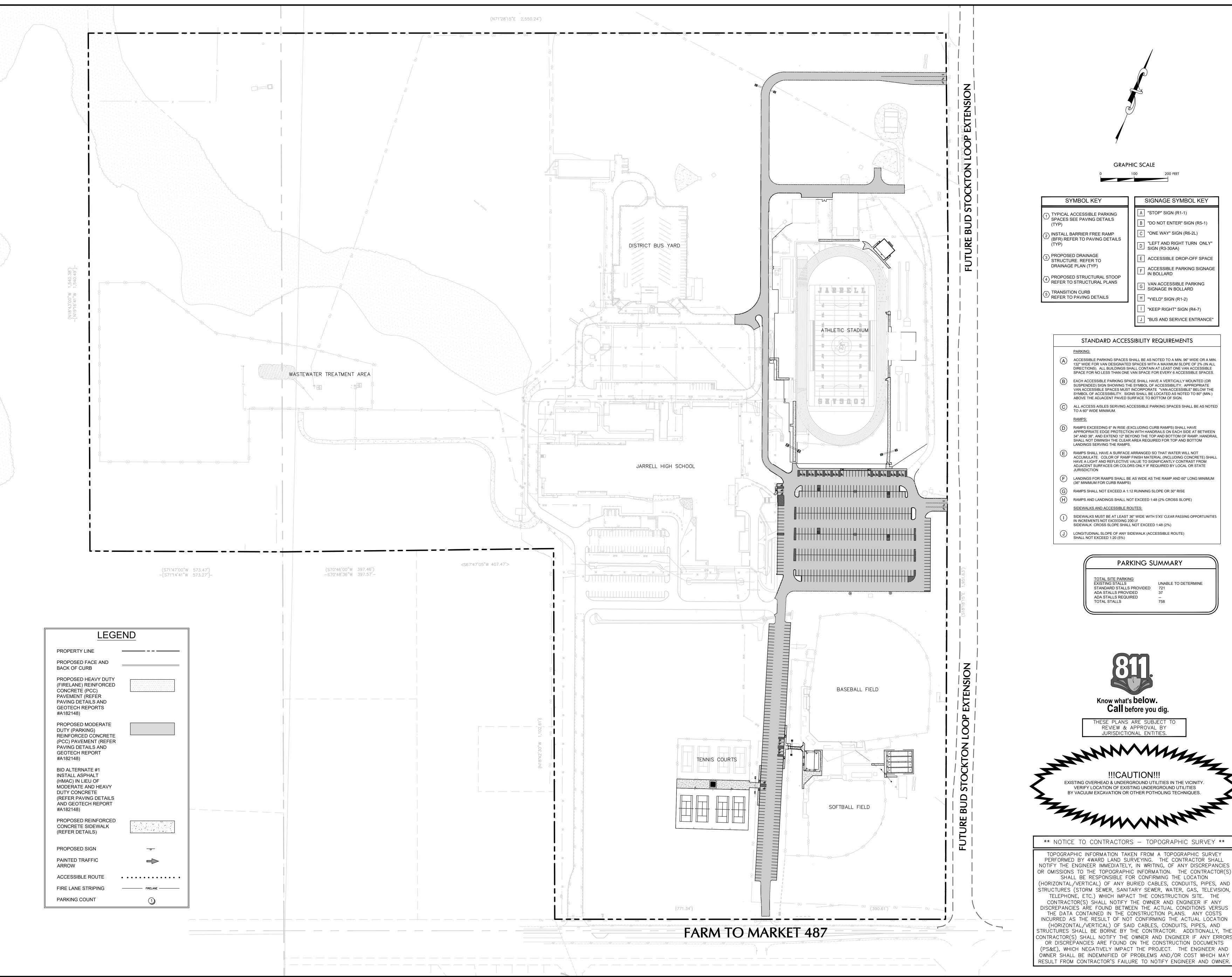
Job No.
1836-06-01


Drawn By:
JMA

Date:
10/28/2021

Sheet No.

G101





TYPICAL ACCESSIBLE PARKING SPACES SEE PAVING DETAILS NSTALL BARRIER FREE RAMP (BFR) REFER TO PAVING DETAILS

STRUCTURE. REFER TO DRAINAGE PLAN (TYP)

Y PROPOSED STRUCTURAL STOOP PREFER TO STRUCTURAL PLANS TRANSITION CURB REFER TO PAVING DETAILS

SIGNAGE SYMBOL KEY A STOP" SIGN (R1-1)

B "DO NOT ENTER" SIGN (R5-1) C "ONE WAY" SIGN (R6-2L) 7 "LEFT AND RIGHT TURN ONLY" ☑ SIGN (R3-30AA)

E ACCESSIBLE DROP-OFF SPACE ACCESSIBLE PARKING SIGNAGE IN BOLLARD

VAN ACCESSIBLE PARKING

SIGNAGE IN BOLLARD H "YIELD" SIGN (R1-2) "KEEP RIGHT" SIGN (R4-7)

"BUS AND SERVICE ENTRANCE"

STANDARD ACCESSIBILITY REQUIREMENTS

ACCESSIBLE PARKING SPACES SHALL BE AS NOTED TO A MIN. 96" WIDE OR A MIN. 132" WIDE FOR VAN DESIGNATED SPACES WITH A MAXIMUM SLOPE OF 2% (IN ALL DIRECTIONS). ALL BUILDINGS SHALL CONTAIN AT LEAST ONE VAN ACCESSIBLE SPACE FOR NO LESS THAN ONE VAN SPACE FOR EVERY 6 ACCESSIBLE SPACES.

EACH ACCESSIBLE PARKING SPACE SHALL HAVE A VERTICALLY MOUNTED (OR SUSPENDED) SIGN SHOWING THE SYMBOL OF ACCESSIBILITY. APPROPRIATE VAN ACCESSIBLE SPACES MUST INCORPORATE "VAN-ACCESSIBLE" BELOW THE SYMBOL OF ACCESSIBILITY. SIGNS SHALL BE LOCATED AS NOTED TO 80" (MIN.) ABOVE THE ADJACENT PAVED SURFACE TO BOTTOM OF SIGN.

ALL ACCESS AISLES SERVING ACCESSIBLE PARKING SPACES SHALL BE AS NOTED TO A 60" WIDE MINIMUM. RAMPS:

RAMPS EXCEEDING 6" IN RISE (EXCLUDING CURB RAMPS) SHALL HAVE APPROPRIATE EDGE PROTECTION WITH HANDRAILS ON ÉACH SIDE AT BETWEEN 34" AND 38", AND EXTEND 12" BEYOND THE TOP AND BOTTOM OF RAMP. HANDRAIL SHALL NOT DIMINISH THE CLEAR AREA REQUIRED FOR TOP AND BOTTOM LANDINGS SERVING THE RAMPS.

RAMPS SHALL HAVE A SURFACE ARRANGED SO THAT WATER WILL NOT ACCUMULATE. COLOR OF RAMP FINISH MATERIAL (INCLUDING CONCRETE) SHALL HAVE A LIGHT AND REFLECTIVE VALUE TO SIGNIFICANTLY CONTRAST FROM ADJACENT SURFACES OR COLORS ONLY IF REQUIRED BY LOCAL OR STATE

LANDINGS FOR RAMPS SHALL BE AS WIDE AS THE RAMP AND 60" LONG MINIMUM (36" MINIMUM FOR CURB RAMPS)

RAMPS SHALL NOT EXCEED A 1:12 RUNNING SLOPE OR 30" RISE RAMPS AND LANDINGS SHALL NOT EXCEED 1:48 (2% CROSS SLOPE)

SIDEWALKS AND ACCESSIBLE ROUTES: SIDEWALKS MUST BE AT LEAST 36" WIDE WITH 5'X5' CLEAR PASSING OPPORTUNITIES

IN INCREMENTS NOT EXCEEDING 200 LF SIDEWALK CROSS SLOPE SHALL NOT EXCEED 1:48 (2%)

J LONGITUDINAL SLOPE OF ANY SIDEWALK (ACCESSIBLE ROUTE) SHALL NOT EXCEED 1:20 (5%)

PARKING SUMMARY

STANDARD STALLS PROVIDED ADA STALLS PROVIDED ADA STALLS REQUIRED

TOTAL STALLS

UNABLE TO DETERMINE

Know what's below.

Call before you dig. THESE PLANS ARE SUBJECT TO

REVIEW & APPROVAL BY

JURISDICTIONAL ENTITIES.

EXISTING OVERHEAD & UNDERGROUND UTILITIES IN THE VICINITY. VERIFY LOCATION OF EXISTING UNDERGROUND UTILITIES BY VACUUM EXCAVATION OR OTHER POTHOLING TECHNIQUES.

** NOTICE TO CONTRACTORS - TOPOGRAPHIC SURVEY **


TOPOGRAPHIC INFORMATION TAKEN FROM A TOPOGRAPHIC SURVEY PERFORMED BY 4WARD LAND SURVEYING. THE CONTRACTOR SHALL NOTIFY THE ENGINEER IMMEDIATELY, IN WRITING, OF ANY DISCREPANCIES OR OMISSIONS TO THE TOPOGRAPHIC INFORMATION. THE CONTRACTOR(S) SHALL BE RESPONSIBLE FOR CONFIRMING THE LOCATION (HORIZONTAL/VERTICAL) OF ANY BURIED CABLES, CONDUITS, PIPES, AND STRUCTURES (STORM SEWER, SANITARY SEWER, WATER, GAS, TELEVISION, TELEPHONE, ETC.) WHICH IMPACT THE CONSTRUCTION SITE. THE CONTRACTOR(S) SHALL NOTIFY THE OWNER AND ENGINEER IF ANY DISCREPANCIES ARE FOUND BETWEEN THE ACTUAL CONDITIONS VERSUS THE DATA CONTAINED IN THE CONSTRUCTION PLANS. ANY COSTS INCURRED AS THE RESULT OF NOT CONFIRMING THE ACTUAL LOCATION (HORIZONTAL/VERTICAL) OF SAID CABLES, CONDUITS, PIPES, AND STRUCTURES SHALL BE BORNE BY THE CONTRACTOR. ADDITIONALLY, THE CONTRACTOR(S) SHALL NOTIFY THE OWNER AND ENGINEER IF ANY ERRORS OR DISCREPANCIES ARE FOUND ON THE CONSTRUCTION DOCUMENTS (PS&E), WHICH NEGATIVELY IMPACT THE PROJECT. THE ENGINEER AND

| LANGAN | Adams

S COMPLEX IMPROVE ARRELL HIGH SCHOO FOR

mnify Adams from all liabilities which may unauthorized use.

Copyright © 2021, Huckabee & Associates, Inc.



Huckabee

OVERALL AREA MAP

PACKAGE 1 1836-06-01

Date: 10/28/2021 Time: 15:09 User: dcraig Style Table: Langan.stb Layout: C4.00 Overall Area Map Document Code: 531012001-0503-CS101-0101

